

Centennial Airport Monthly Noise Report



June 2024

1. TABLE OF CONTENTS

2. Definitions	3
3. About APA's Noise Monitoring Program	4
4. About WebTrak™	5
5. Operations Statistics	6
6. Noise Monitor Reports	7
7. Noise Complaint Statistics	8-10
8. Complaint Map	11
9. Radar Track Density Map	12
10. Notes and Disclaimer	13

2. DEFINITIONS

A-weighted Sound Level – A measure of sound level with weighted frequency characteristics that correspond to human subjective response to noise.

Arrival – The act of an aircraft approaching and landing at an airport.

Ambient Noise Level – The level of noise that is all-encompassing within a given environment for which a single source cannot be determined. It is usually a composite of sounds from many and varied sources near to and far from the noise monitor.

Community Noise Event Level (CNEL) – The average sound level over a 24-hour period, with a penalty of 10dB for nighttime hours between 10:00 PM and 7:00 AM.

Day Night Average Sound Level (DNL) – A measure of the average noise level over a 24-hour day. It is the 24-hour, logarithmic (or energy) average, A-weighted sound pressure level with a 10-decibel penalty applied to the nighttime event levels that occur between 10:00 PM and 7:00 AM.

Decibel (dB) – A logarithmic quantity reflecting the ratio of the sound pressure of the source to a reference pressure. This results in a sound pressure level of about 0 dB for the quietest sounds that we can detect and sound pressure levels of about 120 dB for the loudest sounds that can be heard without pain.

Departure – The act of an aircraft taking flight and leaving the airport.

Energy-Averaged Sound Pressure Level (Leq) – The value or level of a steady, non-fluctuating sound that represents the same sound energy as the actual time-varying sound evaluated over the same time period.

Flight Track - The path along the ground followed by an aircraft in flight.

Instrument Flight Rules (IFR) Rules and regulations established by the FAA to govern flight under conditions in which flight by outside visual reference is not safe. IFR flight depends upon flying by reference to instruments, and navigation is accomplished by reference to electronic signals. It is also a term used by pilots and controllers to indicate the type of flight plan an aircraft is flying, such as an IFR or VFR flight plan.

Local Operations – Operations in the local traffic pattern or within sight of the airport; flight in local practice areas within a 20 mile radius; execute simulated instrument approaches or low airport passes.

Maximum Noise Level (L_{max}) – The peak noise level for a single noise event.

Noise Exposure – The cumulative sound energy affecting a person over a specified period of time.

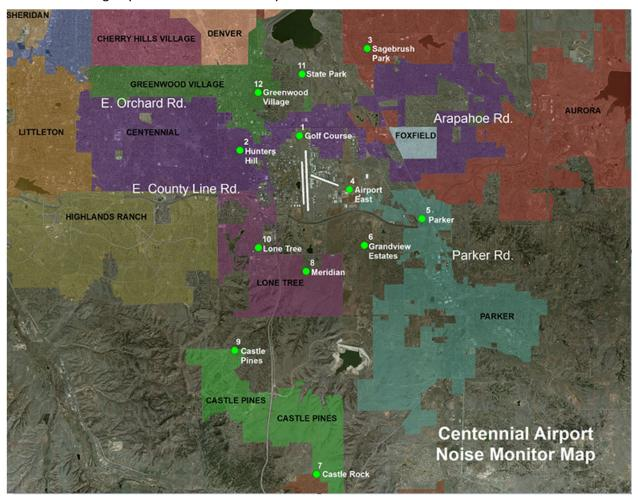
Overflight – Aircraft flight originating and terminating outside the area that transits the airspace without landing.

Visual Flight Rules (VFR) – A set of regulations under which a pilot operates an aircraft in weather conditions generally clear enough to allow the pilot to see where the aircraft is going. A flight plan is not required when the pilot is operating under Visual Flight Rules.

Sound Exposure Level (SEL) – The total energy in the A-weighted sound level measured during a transient noise event. SEL accounts for both the duration and the loudness of a noise event.

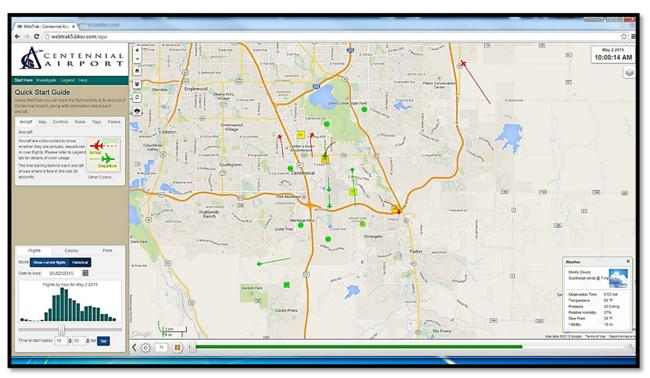
3. ABOUT APA'S NOISE MONITORING PROGRAM

Centennial Airport's (KAPA) Noise and Operations Monitoring System (ANOMS) is a new state of the art system that enables the Arapahoe County Public Airport Authority to monitor and better understand aircraft noise in the vicinity of Centennial Airport. This system is comprised of 12 fixed noise monitoring terminals in the community, as well as 2 portable monitors that are available for short term monitoring anywhere in the community.



4. ABOUT WEBTRAK™

As part of an ongoing program, Centennial Airport now offers an online tracking system for the movement of flights and air traffic patterns within the Denver Metro area. **WebTrak** Flight Tracking and Noise Information System allows concerned individuals to research data about flights to and from Centennial Airport, Denver International Airport, Rocky Mountain Metropolitan Airport, Front Range Airport and Buckley Air Force Base, as well as any transitional air traffic through the region.



How to participate

The general public may use **WebTrak** to investigate a noise or flight that occurred near their location. The system also simplifies the process of filing a noise complaint, offering an easy, online option for residents to register concerns regarding noise levels at the following web addresses:

APA WebTrak:

https://webtrak.emsbk.com/apa?

 $\underline{fbclid=lwAR1xnXwQ2sVwisSZ_szUAlHFtyYBNIZTACOI1PF7ZSH8PPbBxORnnaidUUE}$

Centennial Airport Website: http://www.centennialairport.com

In addition, noise complaints can also be submitted on our noise hotline:

APA Noise Hotline:

303-790-4709

5. OPERATIONS STATISTICS

	IFR ITINERANT			VFR ITINERANT					LOCAL		
	AIR TAXI	G.A.	MILITARY	TOTAL ITINERANT	AIR TAXI	G.A.	MILITARY	TOTAL	G.A.	MILITARY	TOTAL LOCAL
January	2,483	2,640	172	5,295	1,607	5,408	132	7,147	13,881	2	13,883
February	2,374	2,702	161	5,237	1,709	5,384	83	7,176	13,797	2	13,799
March	2,527	2,771	133	5,431	1,947	6,487	89	8,523	16,676	13	16,689
April	2,247	2,606	140	4,993	1,592	5,580	105	7,277	15,502	29	15,531
May	2,659	2,833	164	5,656	1,933	6,068	112	8,113	15,677	24	15,701
June	2,743	2,961	190	5,894	2,145	6,599	97	8,841	14,805	5	14,810
July				0				0			0
August				0				0			0
September				0				0			0
October				0				0			0
November				0				0			0
December				0				0			0
Y-T-D Totals	15,033	16,513	960	32,506	10,933	35,526	618	47,077	90,338	75	90,413
		IFR	OVERFLIGH	ITS		VFR	OVERFLIGHTS				TOTAL
	AIR TAXI	G.A.	MILITARY	TOTAL INTINERANT	AIR TAXI	G.A.	MILITARY	TOTAL			OPERATIONS
January	3	4	4	11	35	61	12	108		January	26,444
February	4	8	1	13	21	36	5	62		February	26,287
March	0	10	1	11	31	31	6	68		March	30,722
April	3	5	3	11	39	47	4	90		April	27,902
May	8	7	0	15	16	60	6	82		May	29,567
June	4	5	1	10	21	61	7	89		June	29,644
July				0				0		July	
August				0				0		August	
September				0				0		September	
October				0				0		October	
November			Ì	0				0		November	
December				0				0		December	
Y-T-D Totals	22	39	10	71	163	296	40	499		Y-T-D Totals	170,566

Definitions

Air Taxi – A company that operates aircraft that carry cargo or mail, or passengers on an on demand or charter basis.

General Aviation (G.A.) – All civil aviation operations other than scheduled air services and non-scheduled air transport operations for remuneration or hire.

Local – Operations are performed by aircraft which operate in the local traffic pattern or within sight of the airport; flight in local practice areas located within a 20-mile radius of the airport; execute simulated instrument approaches or low passes at the airport.

IFR Itinerant – Operations other than local operations conducted under Instrument Flight Rules.

VFR Itinerant – Operations other than local operations conducted under Visual Flight Rules.

Overflight – Operation performed by aircraft that transit the area and did not originate or did not terminate within the airspace.

6. Noise Monitor Reports

The following data displays the amount and associated decibel level of aircraft noise events at a given monitor. An aircraft noise event must contain the following characteristics:

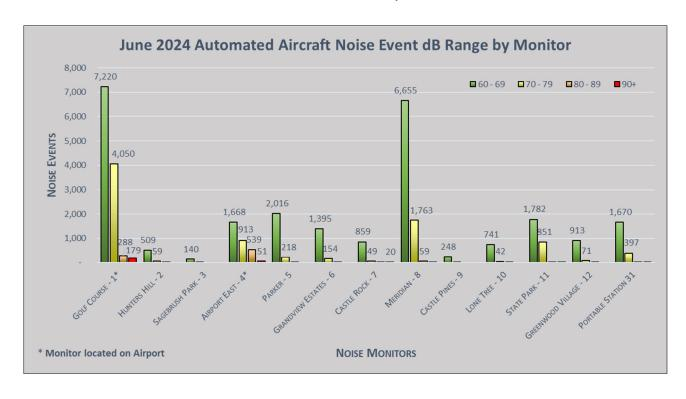
First, the noise event must exceed the ambient noise level. This number varies at every monitor, but is generally greater than 50-55db. Secondly, the noise event must last longer than 5 seconds. Lastly, using radar data, the system must correlate an aircraft with the noise event. This ensures that the sound is not associated with a 'community noise event' such as a lawn mowers or emergency sirens.

The information below reflects only aircraft noise events as described above.

Automated Aircraft Noise Event Decibel Range By Monitor						
Monitor	60-69	70-79	80-89	90+	Totals	
Golf Course- 1*	7,220	4,050	288	179	11,737	
Hunters Hill- 2	509	59	10	0	578	
Sagebrush Park- 3	140	11	0	0	151	
Airport East- 4*	1,668	913	539	51	3,171	
Parker- 5	2,016	218	7	0	2,241	
Grandview Estates- 6	1,395	154	6	0	1,555	
Castle Rock- 7	859	49	9	20	937	
Meridian- 8	6,655	1,763	59	3	8,480	
Castle Pines- 9	248	19	0	0	267	
Lone Tree- 10	741	42	4	0	787	
State Park- 11	1,782	851	8	1	2,642	
Greenwood Village- 12	913	71	5	0	989	
Portable Station 31	1,670	397	16	2	2,085	
Totals	25,816	8,597	951	256	35,620	

**Construction in progress adjacent Noise Monitor 1. Sound events may not be fully be represented by aircraft noise events.

^{*}Monitor located on Airport



7. June 2024 Noise Complaint Statistics

In June, Centennial Airport received 1,639 complaints from 114 households

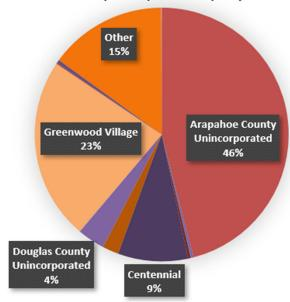
June N	oise Complai	nts	Y	Population	
Municipality	Complaints	Households	Complaints	Households	
Arapahoe County Unincorporated	754	51	3,144	78	98,066
Aurora	5	2	24	5	399,913
Castle Pines	1	1	4	2	14,000
Castle Rock	6	1	51	4	86,000
Centennial	146	3	591	7	108,422
Cherry Hills Village	0	0	0	0	6,442
Denver	34	2	185	3	715,522
Douglas County Unincorporated	57	10	253	14	276,493*
Greenwood Village	381	28	2,039	62	15,691
Highlands Ranch	2	2	7	4	103,444
Lone Tree	7	4	19	9	14,253
Parker	1	1	25	6	68,000
Other	245	9	505	23	UNK
Total	1,639	114	6,847	217	1,906,246

*Douglas County Unincorporated Population with Highlands Ranch Removed

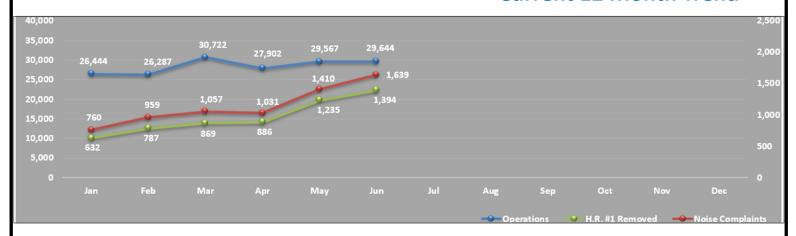
June 2024				
Noise Complaint				
Responses Completed				
Email	141			
Phone	15			
Total	156			

Time Complaint Received	Jun
Day Hours (7:00 am - 9:59pm)	1,264
Night Hours (10:00 pm - 6:59 am)	375
TOTAL	1,639

Complaints per Municipality

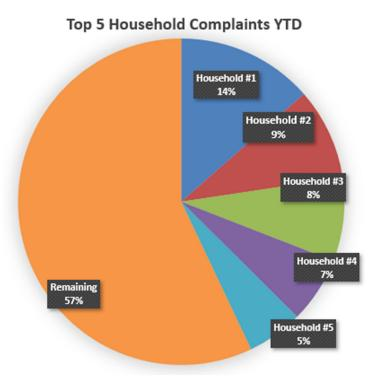


Current 12 Month Trend

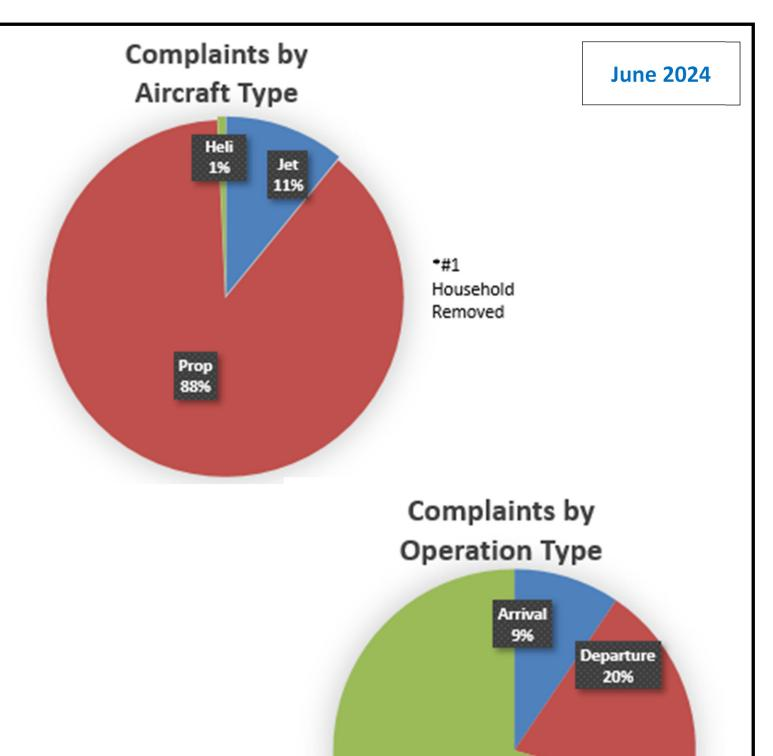


Previous Year 13 Month Trend



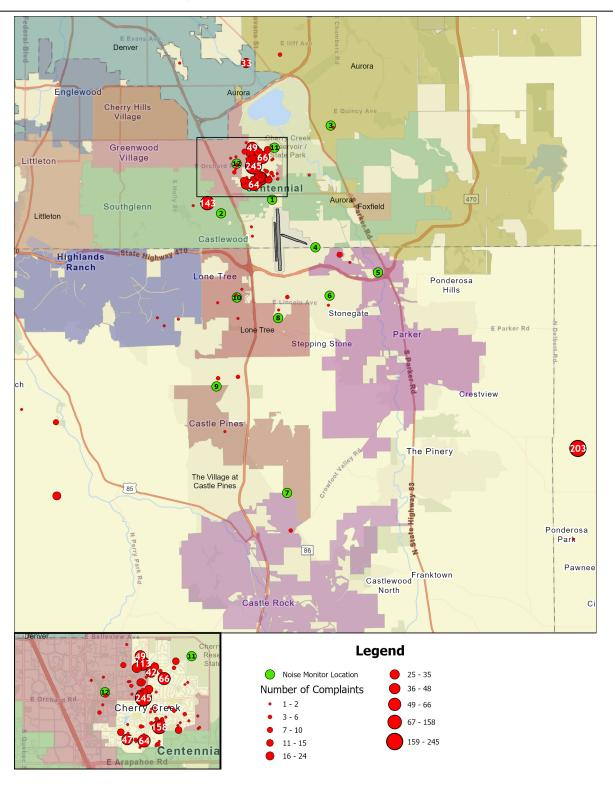


Top 5 Household Complaints YTD					
Household	Complaints	Resides In			
Household #1	927	Arapahoe County			
Household #2	622	Centennial			
Household #3	567	Arapahoe County			
Household #4	448	Other (Elizabeth)			
Household #5	378	Greenwood Village			
Remaining	3,905				
Total	6,847				



Training 71%

8. CENTENNIAL AIRPORT COMPLAINT MAP

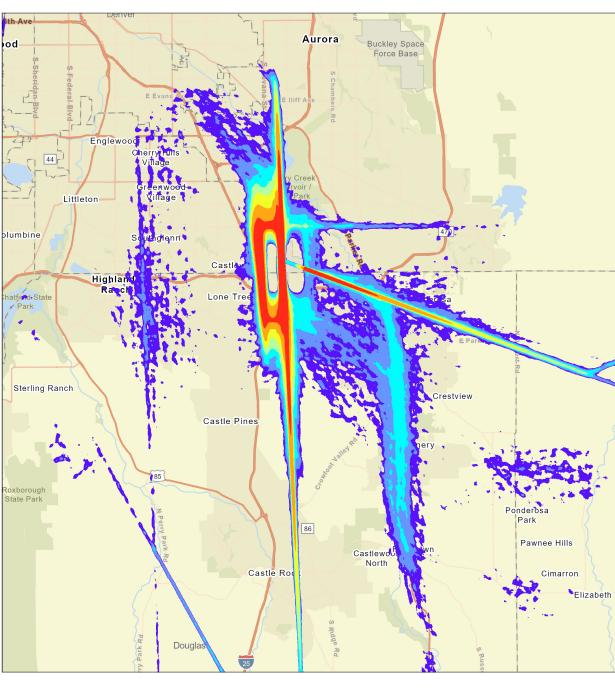


^{**}Larger dots equate to more complaints for that household.

^{**7} households not visible in map view.

9. CENTENNIAL AIRPORT RADAR TRACK DENSITY MAP

The following maps take all of the flight track data for the given time period and create a line density plot. This enables everyone to have a better understanding of where the flight tracks are at, while allowing for historical comparisons. Dark red in the middle of the picture shows the highest density of flight tracks over the runways. The colors gradually move out to blue as the least dense.



June 2024 Flight Tracks associated with Centennial Airport

Lower Density Traffic

Higher Density

10. NOTES AND DISCLAIMER

This report is for informational use only. Every effort has been made to ensure the accuracy of this data; however, the material may be altered as new information is added or updated in the system.

Centennial Airport disclaims any responsibility or liability for any direct or indirect damages resulting from the use of this data. We hope this information provides you with a valuable tool in which to review noise data and characteristics in your area. If you have questions or concerns, please contact the Centennial Airport Noise office at **303-790-0598**.



Noise Hotline: 303-790-4709

www.centennialairport.com