

Centennial Airport Monthly Noise Report



May 2024

1 TABLE OF CONTENTS

2	Definitions	2
3	About APA's Noise Monitoring Program	3
	About WebTrak™	
	Operations Statistics	
	Noise Monitor Reports	
7	Noise Complaint Statistics	.7-9
	Complaint Map	
	Radar Track Density Map	
10	Notes and Disclaimer	12



1 Definitions

A-weighted Sound Level – A measure of sound level with weighted frequency characteristics that correspond to human subjective response to noise.

Arrival – The act of an aircraft approaching and landing at an airport.

Ambient Noise Level – The level of noise that is all-encompassing within a given environment for which a single source cannot be determined. It is usually a composite of sounds from many and varied sources near to and far from the noise monitor.

Community Noise Event Level (CNEL) – The average sound level over a 24-hour period, with a penalty of 10dB for nighttime hours between 10:00 PM and 7:00 AM.

Day Night Average Sound Level (DNL) – A measure of the average noise level over a 24-hour day. It is the 24-hour, logarithmic (or energy) average, A-weighted sound pressure level with a 10-decibel penalty applied to the nighttime event levels that occur between 10:00 PM and 7:00 AM.

Decibel (dB) – A logarithmic quantity reflecting the ratio of the sound pressure of the source to a reference pressure. This results in a sound pressure level of about 0 dB for the quietest sounds that we can detect and sound pressure levels of about 120 dB for the loudest sounds that can be heard without pain.

Departure – The act of an aircraft taking flight and leaving the airport.

Energy-Averaged Sound Pressure Level (Leq) – The value or level of a steady, non-fluctuating sound that represents the same sound energy as the actual time-varying sound evaluated over the same time period.

Flight Track – The path along the ground followed by an aircraft in flight.

Instrument Flight Rules (IFR) Rules and regulations established by the FAA to govern flight under conditions in which flight by outside visual reference is not safe. IFR flight depends upon flying by reference to instruments, and navigation is accomplished by reference to electronic signals. It is also a term used by pilots and controllers to indicate the type of flight plan an aircraft is flying, such as an IFR or VFR flight plan.

Local Operations – Operations in the local traffic pattern or within sight of the airport; flight in local practice areas within a 20 mile radius; execute simulated instrument approaches or low airport passes.

Maximum Noise Level (L_{max)} – The peak noise level for a single noise event.

Noise Exposure – The cumulative sound energy affecting a person over a specified period of time.

Overflight – Aircraft flight originating and terminating outside the area that transits the airspace without landing.

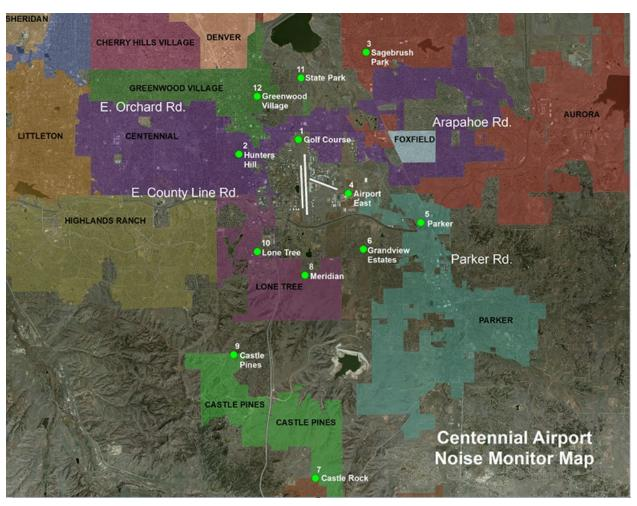
Visual Flight Rules (VFR) – A set of regulations under which a pilot operates an aircraft in weather conditions generally clear enough to allow the pilot to see where the aircraft is going. A flight plan is not required when the pilot is operating under Visual Flight Rules.

Sound Exposure Level (SEL) – The total energy in the A-weighted sound level measured during a transient noise event. SEL accounts for both the duration and the loudness of a noise event.

Overview

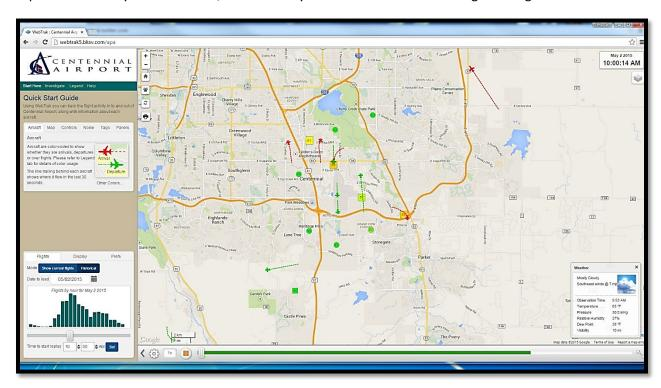
3 ABOUT APA'S NOISE MONITORING PROGRAM

Centennial Airport's (KAPA) Noise and Operations Monitoring System (ANOMS) is a new state of the art system that enables the Arapahoe County Public Airport Authority to monitor and better understand aircraft noise in the vicinity of Centennial Airport. This system is comprised of 12 fixed noise monitoring terminals in the community, as well as 2 portable monitors that are available for short term monitoring anywhere in the community.



4 ABOUT WEBTRAK™

As part of an ongoing program, Centennial Airport now offers an online tracking system for the movement of flights and air traffic patterns within the Denver Metro area. **WebTrak** Flight Tracking and Noise Information System allows concerned individuals to research data about flights to and from Centennial Airport, Denver International Airport, Rocky Mountain Metropolitan Airport, Front Range Airport and Buckley Air Force Base, as well as any transitional air traffic through the region.



How to participate

The general public may use **WebTrak** to investigate a noise or flight that occurred near their location. The system also simplifies the process of filing a noise complaint, offering an easy, online option for residents to register concerns regarding noise levels at the following web addresses:

APA WebTrak:

https://webtrak.emsbk.com/apa?fbclid=IwAR1xnXwQ2sVwisSZ_szUAlHFtyYBNIZTACOI1PF7ZSH8PPbBxORnnaidUUE

Centennial Airport Website: http://www.centennialairport.com

In addition, noise complaints can also be submitted on our noise hotline:

APA Noise Hotline:

303-790-4709

5 OPERATIONS STATISTICS

	IFR ITINERANT			VFR ITINERANT				LOCAL			
	AIR TAXI	G.A.	MILITARY	TOTAL ITINERANT	AIR TAXI	G.A.	MILITARY	TOTAL	G.A.	MILITARY	TOTAL LOCAL
January	2,483	2,640	172	5,295	1,607	5,408	132	7,147	13,881	2	13,883
February	2,374	2,702	161	5,237	1,709	5,384	83	7,176	13,797	2	13,799
March	2,527	2,771	133	5,431	1,947	6,487	89	8,523	16,676	13	16,689
April	2,247	2,606	140	4,993	1,592	5,580	105	7,277	15,502	29	15,531
May	2,659	2,833	164	5,656	1,933	6,068	112	8,113	15,677	24	15,701
June				0				0			0
July				0				0			0
August				0				0			0
September				0				0			0
October				0				0			0
November				0				0			0
December				0				0			0
Y-T-D Totals	12,290	13,552	770	26,612	8,788	28,927	521	38,236	75,533	70	75,603
	IFR OVERFLIGHTS		VFR OVERFLIGHTS						TOTAL		
	AIR TAXI	G.A.	MILITARY	TOTAL INTINERANT	AIR TAXI	G.A.	MILITARY	TOTAL			OPERATIONS
January	3	4	4	11	35	61	12	108		January	26,444
February	4	8	1	13	21	36	5	62		February	26,287
March	0	10	1	11	31	31	6	68		March	30,722
April	3	5	3	11	39	47	4	90		April	27,902
May	8	7	0	15	16	60	6	82		May	29,567
June				0				0		June	
July				0				0		July	
August				0				0		August	
September				0				0		September	
October				0				0		October	
November				0				0		November	
December				0				0		December	
Y-T-D Totals	18	34	9	61	142	235	33	410		Y-T-D Totals	140.922

Definitions

Air Taxi – A company that operates aircraft that carry cargo or mail, or passengers on an on demand or charter basis.

General Aviation (G.A.) – All civil aviation operations other than scheduled air services and non-scheduled air transport operations for remuneration or hire.

Local – Operations are performed by aircraft which operate in the local traffic pattern or within sight of the airport; flight in local practice areas located within a 20-mile radius of the airport; execute simulated instrument approaches or low passes at the airport.

IFR Itinerant – Operations other than local operations conducted under Instrument Flight Rules.

VFR Itinerant – Operations other than local operations conducted under Visual Flight Rules.

Overflight – Operation performed by aircraft that transit the area and did not originate or did not terminate within the airspace.

6 NOISE MONITOR REPORTS

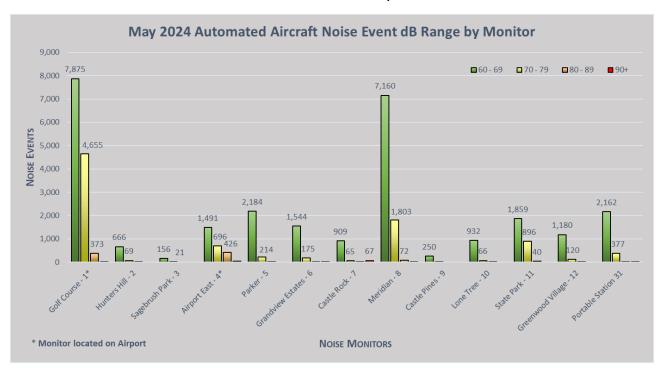
The following data displays the amount and associated decibel level of aircraft noise events at a given monitor. An aircraft noise event must contain the following characteristics:

First, the noise event must exceed the ambient noise level. This number varies at every monitor, but is generally greater than 50-55db. Secondly, the noise event must last longer than 5 seconds. Lastly, using radar data, the system must correlate an aircraft with the noise event. This ensures that the sound is not associated with a 'community noise event' such as a lawn mowers or emergency sirens.

The information below reflects only aircraft noise events as described above.

Automated Aircraft Noise Event Decibel Range By Monitor						
Monitor	60-69	70-79	80-89	90+	Totals	
Golf Course- 1*	7,875	4,655	373	11	12,914	
Hunters Hill- 2	666	69	8	0	743	
Sagebrush Park- 3	156	21	0	0	177	
Airport East- 4*	1,491	696	426	48	2,661	
Parker- 5	2,184	214	6	0	2,404	
Grandview Estates- 6	1,544	175	4	1	1,724	
Castle Rock- 7	909	65	14	67	1,055	
Meridian- 8	7,160	1,803	72	5	9,040	
Castle Pines- 9	250	20	0	0	270	
Lone Tree- 10	932	66	3	0	1,001	
State Park- 11	1,859	896	40	0	2,795	
Greenwood Village- 12	1,180	120	9	0	1,309	
Portable Station 31	2,162	377	15	1	2,555	
Totals	28,368	9,177	970	133	38,648	

*Monitor located on Airport



7 May 2024 Noise Complaint Statistics

In May, Centennial Airport received 1,410 complaints from 95 households.

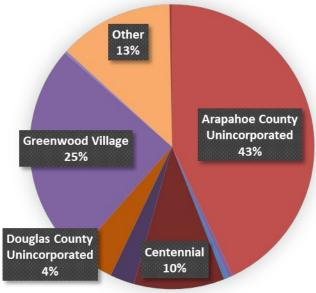
May N	oise Compla	nints	Y	Population	
Municipality	ipality Complaints Households		Complaints	Households	
Arapahoe					
County	606	42	2,390	59	98,066
Unincorporated					
Aurora	8	2	19	4	399,913
Castle Pines	0	0	3	2	14,000
Castle Rock	7	1	45	4	86,000
Centennial	145	2	445	6	108,422
Cherry Hills Village	0	0	0	0	6,442
Denver	39	1	151	2	715,522
Douglas County Unincorporated	63	8	196	11	276,493*
Greenwood Village	351	26	1,658	50	15,691
Highlands Ranch	0	0	5	3	103,444
Lone Tree	4	2	12	6	14,253
Parker	4	2	24	5	68,000
Other	183	9	260	21	UNK
Total	1,410	95	5,208	173	1,906,246

^{*}Douglas County Unincorporated Population with Highlands Ranch Removed

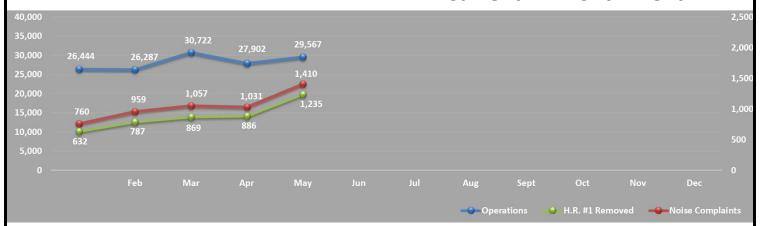
Complaints per Municipality

May 2024				
Noise Complaint				
Responses Completed				
Email 112				
Phone	18			
Total 130				

Time Complaint Received	Мау
Day Hours (7:00 am - 9:59pm)	1,268
Night Hours (10:00 pm - 6:59 am)	142
TOTAL	1,410



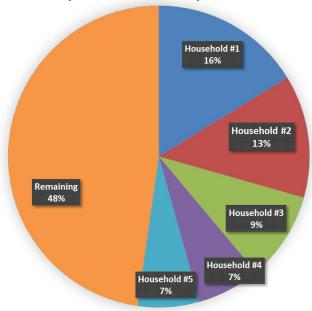
Current 12 Month Trend



Previous Year 13 Month Trend



Top 5 Household Complaints YTD

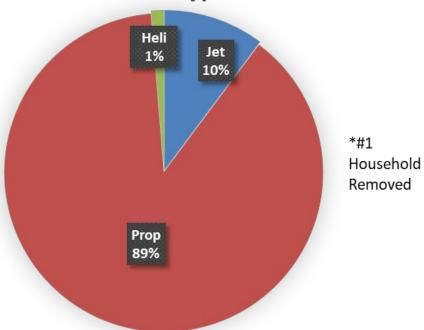


Top 5 Household Complaints YTD					
Household	Complaints	Resides In			
Household #1	847	Arapahoe County			
Household #2	684	Greenwood Village			
Household #3	494	Centennial			
Household #4	353	Arapahoe County			
Household #5	344	Greenwood Village			
Remaining		2,486			
Total		5,208			

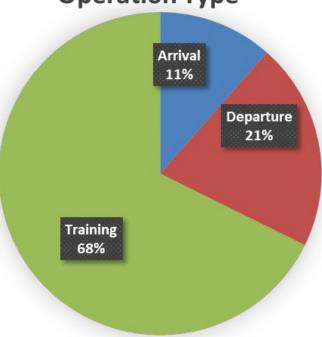
Page **8** of **12**

May 2024

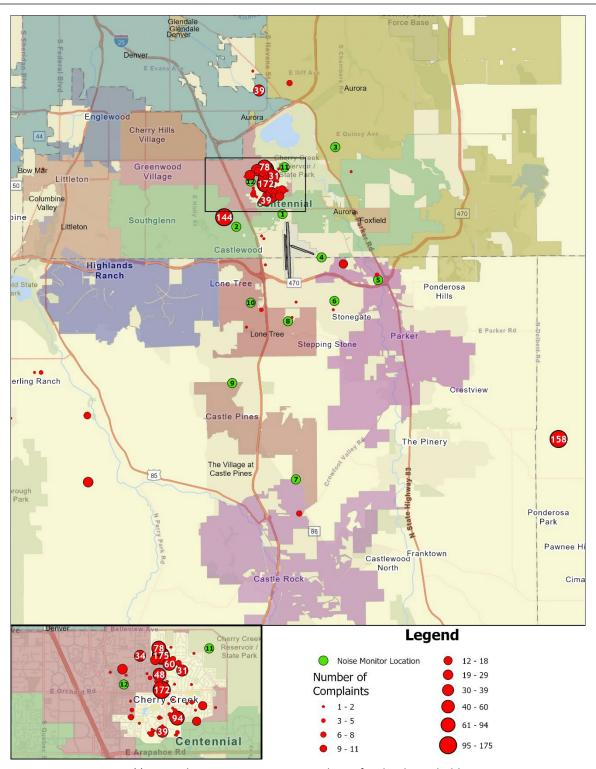
Complaints by Aircraft Type



Complaints by Operation Type



8 CENTENNIAL AIRPORT COMPLAINT MAP

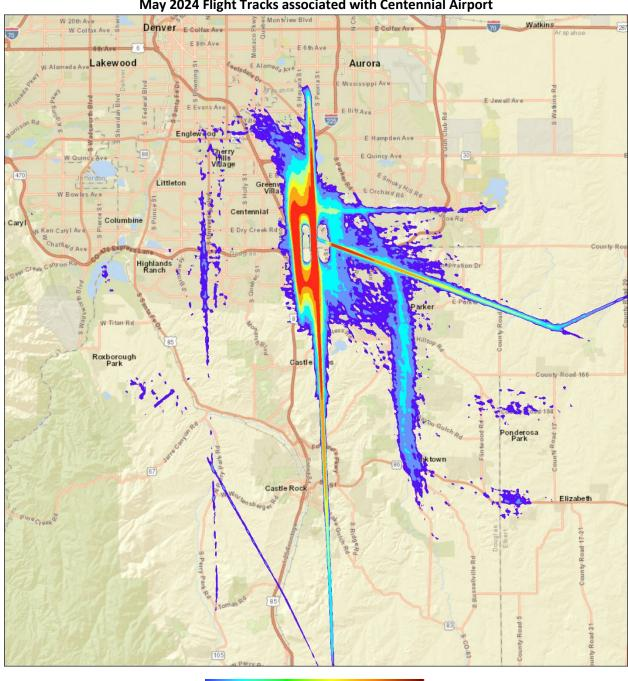


^{**}Larger dots equate to more complaints for that household.

^{**6} households not visible in map view.

CENTENNIAL AIRPORT RADAR TRACK DENSITY MAP

The following maps take all of the flight track data for the given time period and create a line density plot. This enables everyone to have a better understanding of where the flight tracks are at, while allowing for historical comparisons. Dark red in the middle of the picture shows the highest density of flight tracks over the runways. The colors gradually move out to blue as the least dense.



May 2024 Flight Tracks associated with Centennial Airport

Lower Density Traffic

Higher Density Traffic

10 Notes and Disclaimer

This report is for informational use only. Every effort has been made to ensure the accuracy of this data; however, the material may be altered as new information is added or updated in the system.

Centennial Airport disclaims any responsibility or liability for any direct or indirect damages resulting from the use of this data. We hope this information provides you with a valuable tool in which to review noise data and characteristics in your area. If you have questions or concerns, please contact the Centennial Airport Noise office at **303-790-0598**.



Noise Hotline: 303-790-4709 www.centennialairport.com