

Centennial Airport

Monthly Noise Report



13. March 2023

1 TABLE OF CONTENTS

2	Definitions	2
3	About APA's Noise Monitoring Program	3
4	About WebTrak [™]	4
5	Operations Statistics	5
6	Noise Monitor Reports	6
7	Noise Complaint Statistics	7-9
8	Complaint Map	10
9	Radar Track Density Map	11
10	Notes and Disclaimer	12



A-weighted Sound Level – A measure of sound level with weighted frequency characteristics that correspond to human subjective response to noise.

Arrival – The act of an aircraft approaching and landing at an airport.

Ambient Noise Level – The level of noise that is all-encompassing within a given environment for which a single source cannot be determined. It is usually a composite of sounds from many and varied sources near to and far from the noise monitor.

Community Noise Event Level (CNEL) – The average sound level over a 24-hour period, with a penalty of 10dB for nighttime hours between 10:00 PM and 7:00 AM.

Day Night Average Sound Level (DNL) – A measure of the average noise level over a 24-hour day. It is the 24-hour, logarithmic (or energy) average, A-weighted sound pressure level with a 10-decibel penalty applied to the nighttime event levels that occur between 10:00 PM and 7:00 AM.

Decibel (dB) – A logarithmic quantity reflecting the ratio of the sound pressure of the source to a reference pressure. This results in a sound pressure level of about 0 dB for the quietest sounds that we can detect and sound pressure levels of about 120 dB for the loudest sounds that can be heard without pain.

Departure – The act of an aircraft taking flight and leaving the airport.

Energy-Averaged Sound Pressure Level (Leq) – The value or level of a steady, non-fluctuating sound that represents the same sound energy as the actual time-varying sound evaluated over the same time period.

Flight Track – The path along the ground followed by an aircraft in flight.

Instrument Flight Rules (IFR) Rules and regulations established by the FAA to govern flight under conditions in which flight by outside visual reference is not safe. IFR flight depends upon flying by reference to instruments, and navigation is accomplished by reference to electronic signals. It is also a term used by pilots and controllers to indicate the type of flight plan an aircraft is flying, such as an IFR or VFR flight plan.

Local Operations – Operations in the local traffic pattern or within sight of the airport; flight in local practice areas within a 20 mile radius; execute simulated instrument approaches or low airport passes.

Maximum Noise Level (L_{max)} – The peak noise level for a single noise event.

Noise Exposure – The cumulative sound energy affecting a person over a specified period of time.

Overflight – Aircraft flight originating and terminating outside the area that transits the airspace without landing.

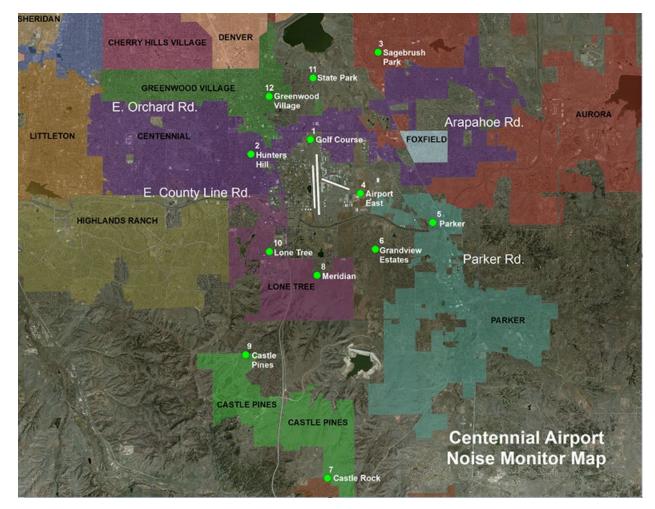
Visual Flight Rules (VFR) – A set of regulations under which a pilot operates an aircraft in weather conditions generally clear enough to allow the pilot to see where the aircraft is going. A flight plan is not required when the pilot is operating under Visual Flight Rules.

Sound Exposure Level (SEL) – The total energy in the A-weighted sound level measured during a transient noise event. SEL accounts for both the duration and the loudness of a noise event.

Overview

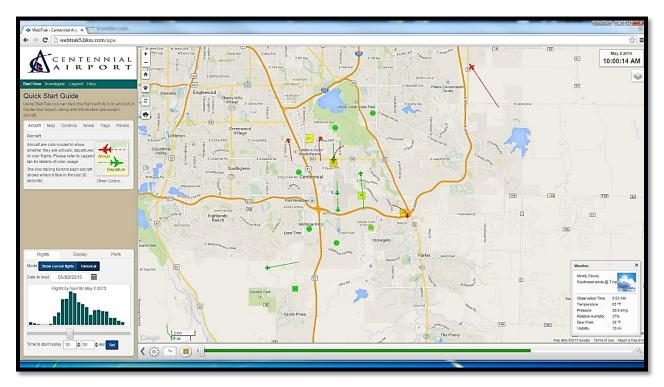
3 ABOUT APA'S NOISE MONITORING PROGRAM

Centennial Airport's (KAPA) Noise and Operations Monitoring System (ANOMS) is a new state of the art system that enables the Arapahoe County Public Airport Authority to monitor and better understand aircraft noise in the vicinity of Centennial Airport. This system is comprised of 12 fixed noise monitoring terminals in the community, as well as 2 portable monitors that are available for short term monitoring anywhere in the community.



4 ABOUT WEBTRAK[™]

As part of an ongoing program, Centennial Airport now offers an online tracking system for the movement of flights and air traffic patterns within the Denver Metro area. **WebTrak** Flight Tracking and Noise Information System allows concerned individuals to research data about flights to and from Centennial Airport, Denver International Airport, Rocky Mountain Metropolitan Airport, Front Range Airport and Buckley Air Force Base, as well as any transitional air traffic through the region.



How to participate

The general public may use **WebTrak** to investigate a noise or flight that occurred near their location. The system also simplifies the process of filing a noise complaint, offering an easy, online option for residents to register concerns regarding noise levels at the following web addresses:

APA WebTrak:

https://webtrak.emsbk.com/apa?fbclid=IwAR1xnXwQ2sVwisSZ_szUAIHFtyYBNI ZTACOI1PF7ZSH8PPbBxORnnaidUUE

Centennial Airport Website: http://www.centennialairport.com

In addition, noise complaints can also be submitted on our noise hotline:

APA Noise Hotline: 303-790-4709

	IFR ITINERANT			VFR ININERANT				LOCAL			
	AIR TAXI	G.A.	MILITARY	TOTAL INTINERANT	AIR TAXI	G.A.	MILITARY	TOTAL	G.A.	MILITARY	TOTAL LOCAL
January	2,304	3,055	99	5,458	896	5,213	69	6,178	11,936	25	11,961
February	2,180	2,883	123	5,186	1,046	5,388	85	6,519	12,426	20	12,446
March	2,512	3,260	187	5,959	1,555	5,523	100	7,178	14,989	20	15,009
April				0				0			0
May				0				0			0
June				0				0			0
July				0				0			0
August				0				0			0
September				0				0			0
October				0				0			0
November				0				0			0
December				0				0			0
Y-T-D Totals	6,996	9,198	409	16,603	3,497	16,124	254	19,875	39,351	65	39,416
	IFR OVERFLIGHTS			VFR OVERFLIGHTS						TOTAL	
	AIR TAXI	G.A.	MILITARY	TOTAL INTINERANT	AIR TAXI	G.A.	MILITARY	TOTAL			OPERATIONS
January	2	4	4	10	43	73	11	127		January	23,734
February	6	4	2	12	31	80	1	112		February	24,275
March	0	0	3	3	24	90	4	118		March	28,267
April				0				0		April	
May				0				0		May	
June				0				0		June	
July				0				0		July	
August				0				0		August	
September				0				0		September	
October				0				0		October	
November				0				0		November	
December				0				0		December	
Y-T-D Totals	8	8	9	25	98	243	16	357		Y-T-D Totals	76.276

DEDATIONIC STATICTICC

Definitions

Air Taxi – A company that operates aircraft that carry cargo or mail, or passengers on an on demand or charter basis.

General Aviation (G.A.) – All civil aviation operations other than scheduled air services and non-scheduled air transport operations for remuneration or hire.

Local – Operations are performed by aircraft which operate in the local traffic pattern or within sight of the airport; flight in local practice areas located within a 20-mile radius of the airport; execute simulated instrument approaches or low passes at the airport.

IFR Itinerant – Operations other than local operations conducted under Instrument Flight Rules.

VFR Itinerant – Operations other than local operations conducted under Visual Flight Rules.

Overflight – Operation performed by aircraft that transit the area and did not originate or did not terminate within the airspace.

6 NOISE MONITOR REPORTS

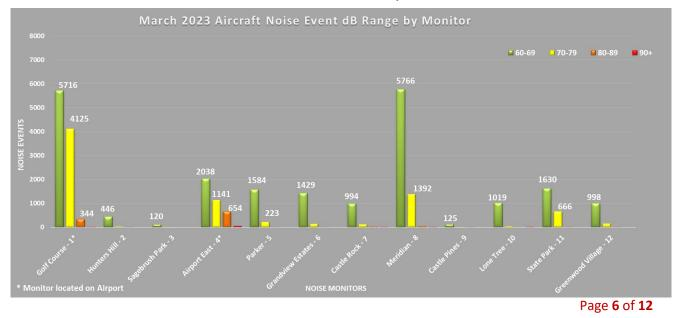
The following data displays the amount and associated decibel level of aircraft noise events at a given monitor. An aircraft noise event must contain the following characteristics:

First, the noise event must exceed the ambient noise level. This number varies at every monitor, but is generally greater than 50-55db. Secondly, the noise event must last longer than 5 seconds. Lastly, using radar data, the system must correlate an aircraft with the noise event. This ensures that the sound is not associated with a 'community noise event' such as a lawn mowers or emergency sirens.

March 2023 Aircraft Noise Event Decibel Range By							
Monitor							
Monitor	60-69	70-79	80-89	90+	Totals		
Golf Course- 1*	5716	4125	344	8	10193		
Hunters Hill- 2	446	36	2	0	484		
Sagebrush Park- 3	120	9	0	0	129		
Airport East- 4*	2038	1141	654	53	3886		
Parker- 5	1584	223	4	0	1811		
Grandview Estates- 6	1429	147	3	0	1579		
Castle Rock- 7	994	124	32	1	1151		
Meridian- 8	5766	1392	45	1	7204		
Castle Pines- 9	125	14	2	0	141		
Lone Tree- 10	1019	53	0	5	1077		
State Park- 11	1630	666	13	0	2309		
Greenwood Village- 12	998	156	1	0	1155		
Totals	21865	8086	1100	68	31119		

The information below reflects only aircraft noise events as described above.

*Monitor located on Airport

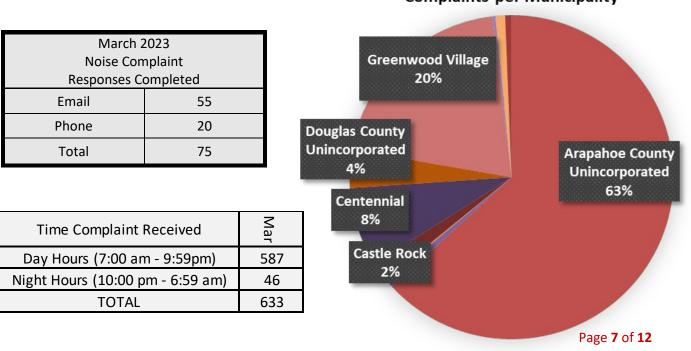


7 MARCH 2023 NOISE COMPLAINT STATISTICS

March I	Noise Comp	laints	Y	Population	
Municipality	Complaints	Households	Complaints	Households	Census 2018
Arapahoe County Unincorporated	400	46	820	67	83,764
Aurora	5	2	11	2	374,114
Castle Pines	1	1	2	2	10,507
Castle Rock	12	3	52	4	64,827
Centennial	50	3	175	5	110,831
Cherry Hills Village	0	0	0	0	6,650
Denver	0	0	0	0	716,492
Douglas County Unincorporated	24	4	48	6	100,536*
Greenwood Village	129	23	690	33	15,801
Highlands Ranch	2	1	6	3	105,264
Lone Tree	0	0	11	3	14,653
Parker	4	2	5	3	55,636
Other	6	4	38	7	UNK
Total	633	89	1858	135	1,659,075

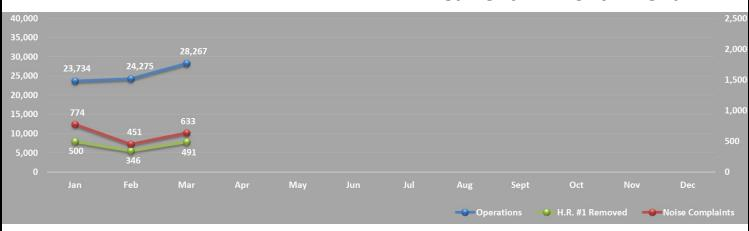
In March, Centennial Airport received <u>633</u> complaints from <u>89</u> households.

*Douglas County Unincorporated Population with Highlands Ranch Removed



Complaints per Municipality

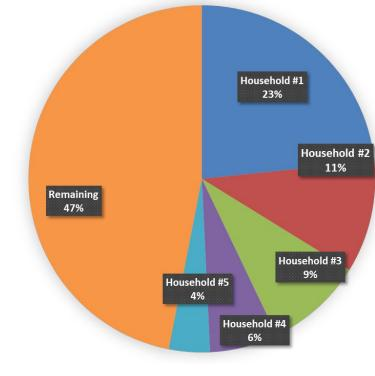
Current 12 Month Trend



Previous Year 13 Month Trend

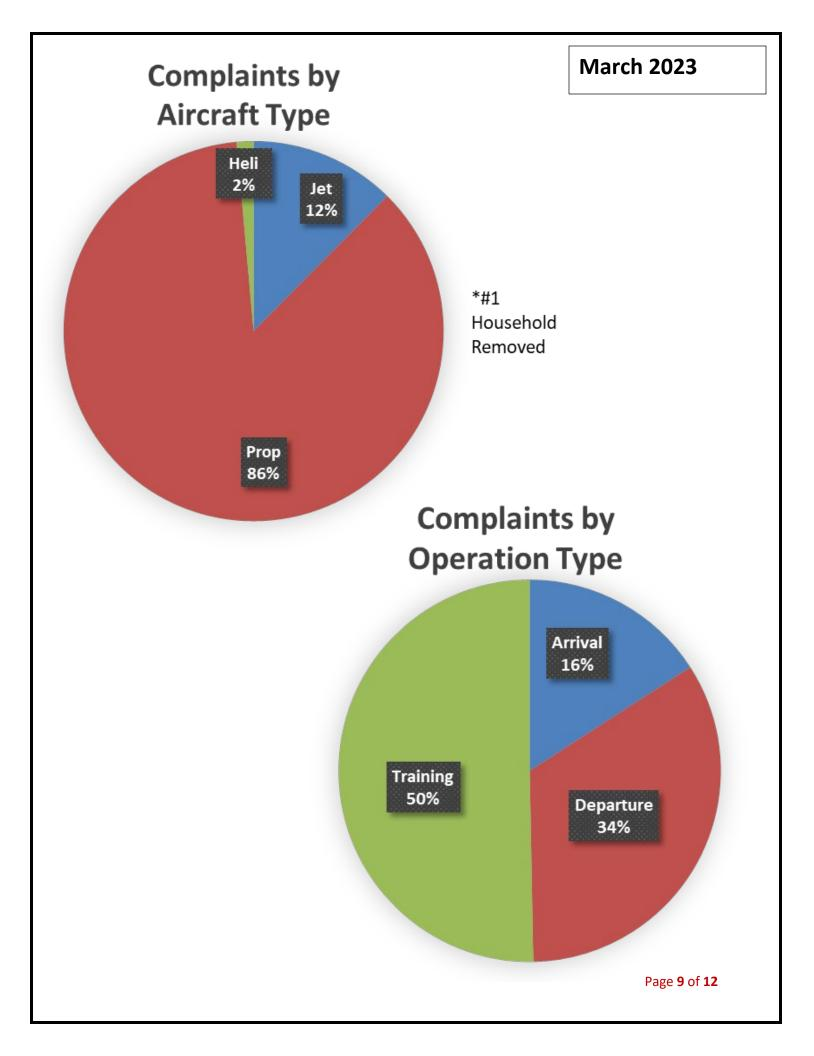


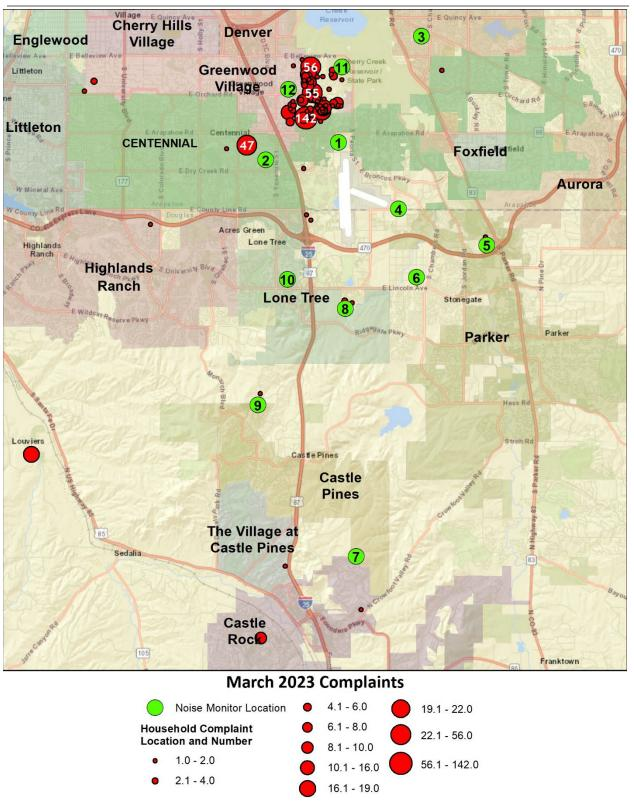
Top 5 Household Complaints YTD



Top 5 Household Complaints					
Household	Complaints	Households			
Household #1	434	Greenwood Village			
Household #2	194	Arapahoe County			
Household #3	169	Centennial			
Household #4	118	Arapahoe County			
Household #5	71	Arapahoe County			
Remaining	872				
Total	1,858				
Dage 9 of 13					

Page 8 of 12



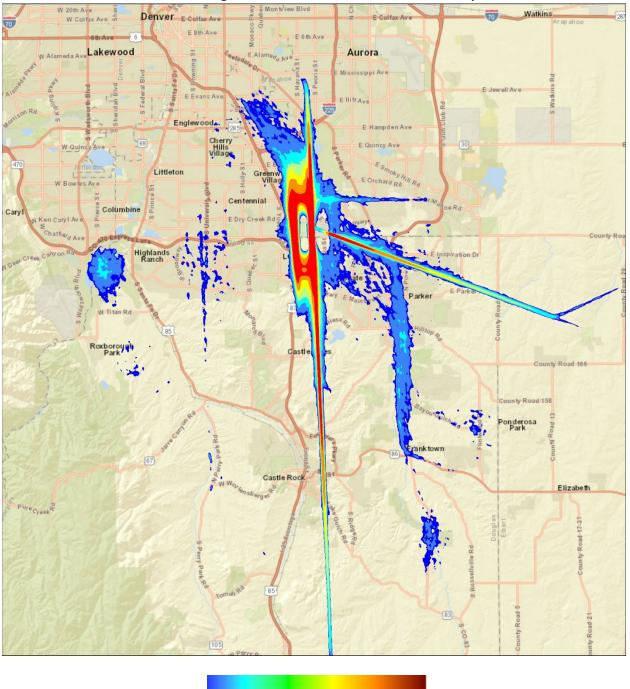


8 CENTENNIAL AIRPORT COMPLAINT MAP

**Larger dots equate to more complaints for that particular households

9 CENTENNIAL AIRPORT RADAR TRACK DENSITY MAP

The following maps take all of the flight track data for the given time period and create a line density plot. This enables everyone to have a better understanding of where the flight tracks are at, while allowing for historical comparisons. Dark red in the middle of the picture shows the highest density of flight tracks over the runways. The colors gradually move out to blue as the least dense.



Lower Density Traffic



Page **11** of **12**

Higher Density Traffic

10 NOTES AND DISCLAIMER

This report is for informational use only. Every effort has been made to ensure the accuracy of this data; however, the material may be altered as new information is added or updated in the system.

Centennial Airport disclaims any responsibility or liability for any direct or indirect damages resulting from the use of this data. We hope this information provides you with a valuable tool in which to review noise data and characteristics in your area. If you have questions or concerns, please contact the Centennial Airport Noise office at **303-790-0598.**



Noise Hotline: 303-790-4709 <u>www.centennialairport.com</u>